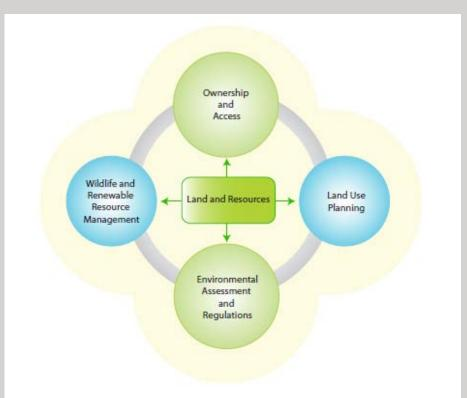
### **THE BIG PICTURE**



#### Board Forum Technical Training December 15, 2010

### **Activities in the NWT**










#### ....and more activities!



### Balance with....












#### Decisions.....








### Respecting...







phillipmartin.info



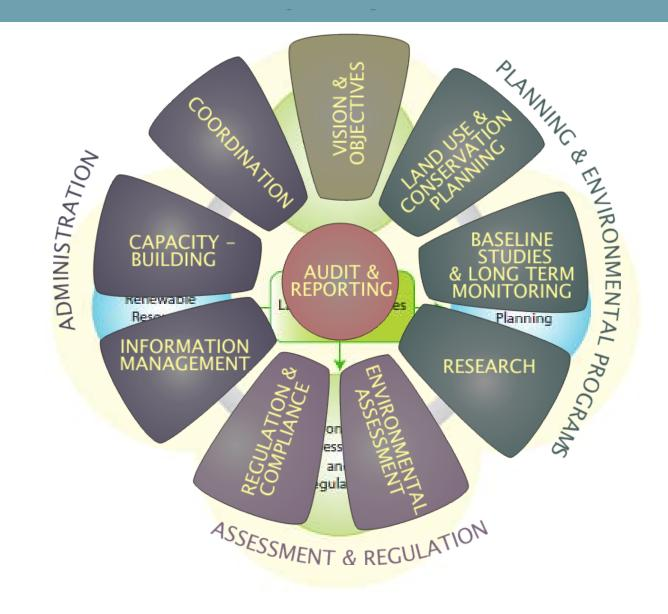


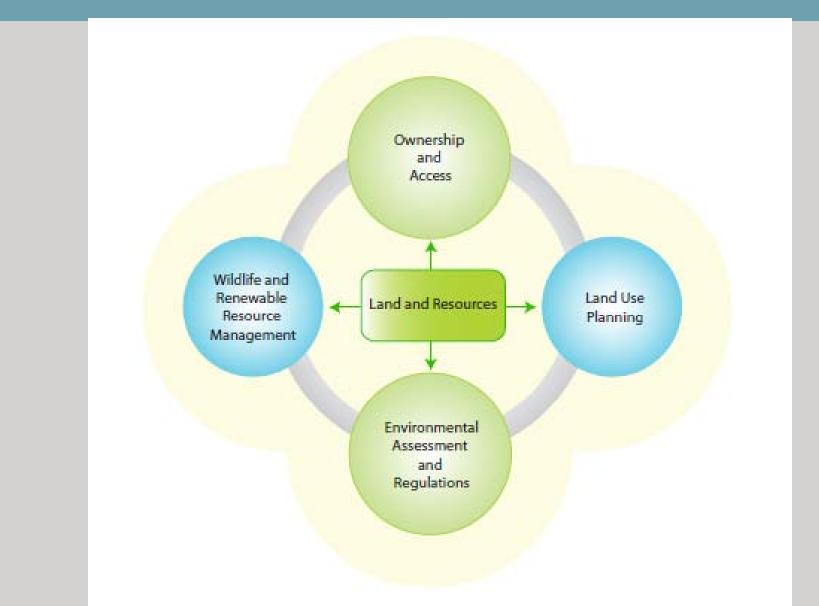




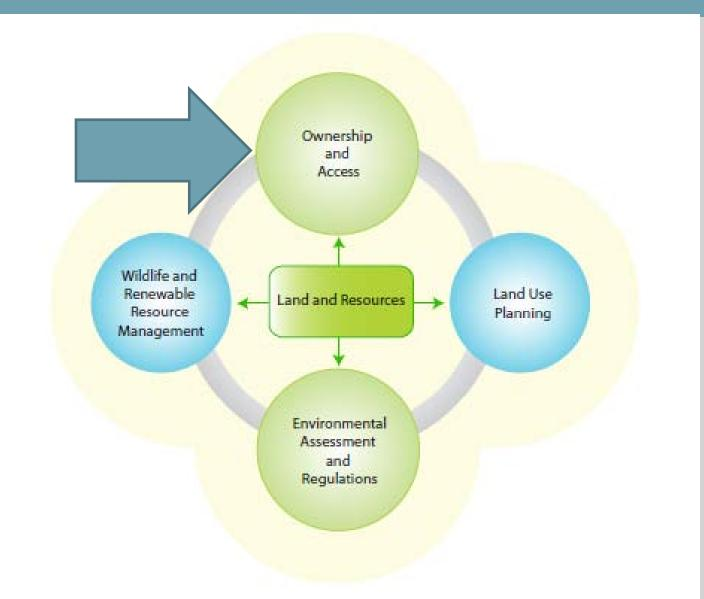




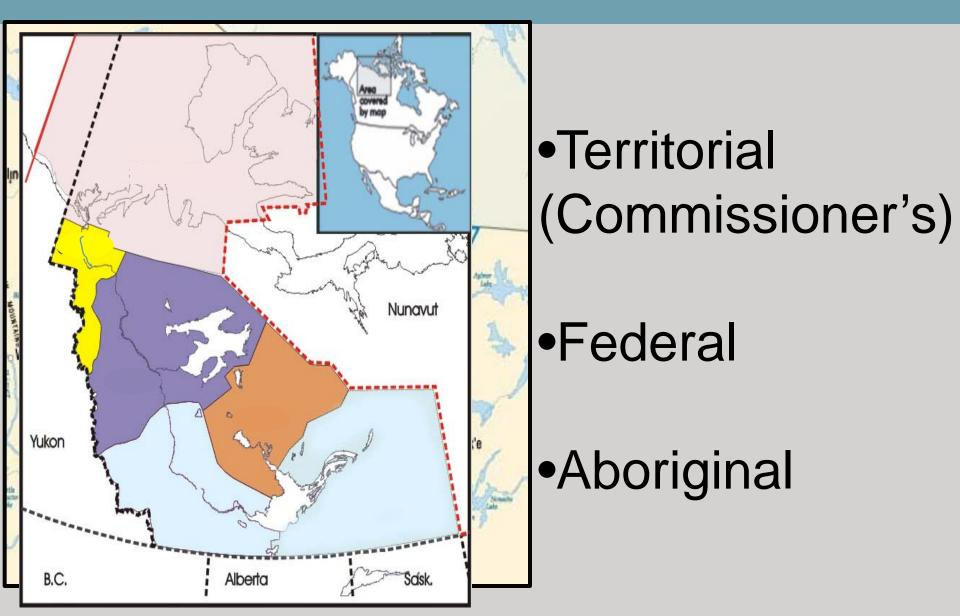








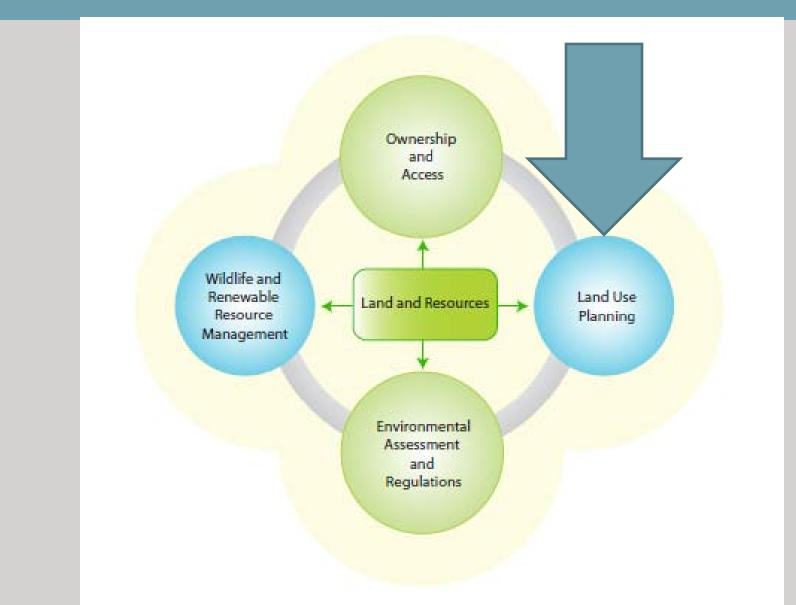
### Land Ownership



# What Tools do we use?

# Land Owners (Federal, Territorial, Aboriginal)

- Leases, Licences of Occupation
- Other ownership mechanisms
- Terms and Conditions
  - When, what, how, where
- Financial Agreements



## Land Use Planning



# What Tools do we use?

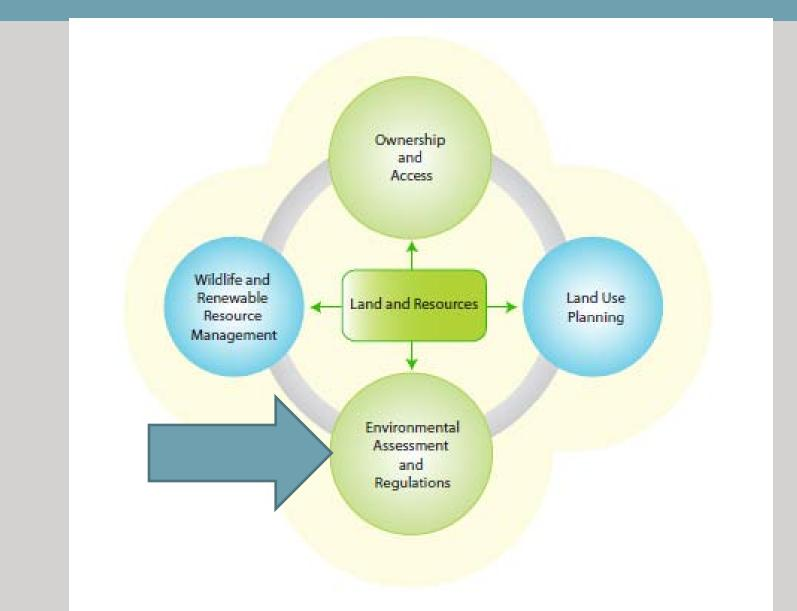
### Land Use Planning

BALANCE

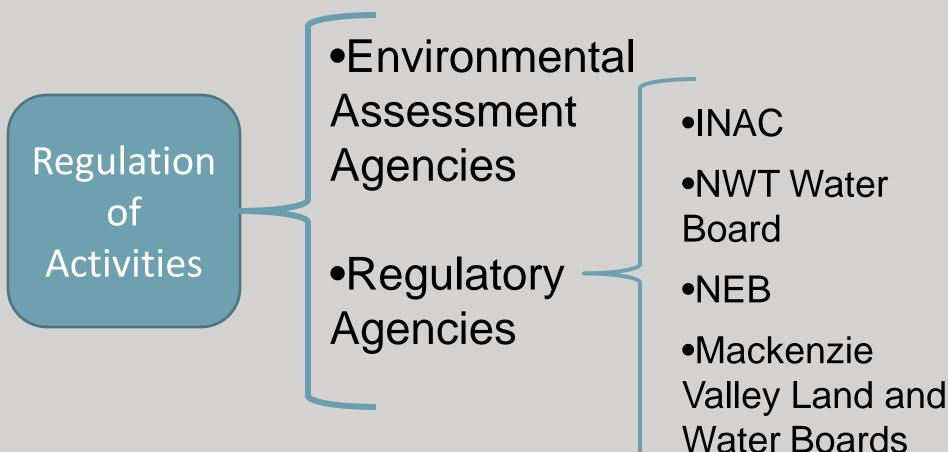
VALUES

Knowledge of the LAND -Traditional Knowledge -Scientific -Geoscience

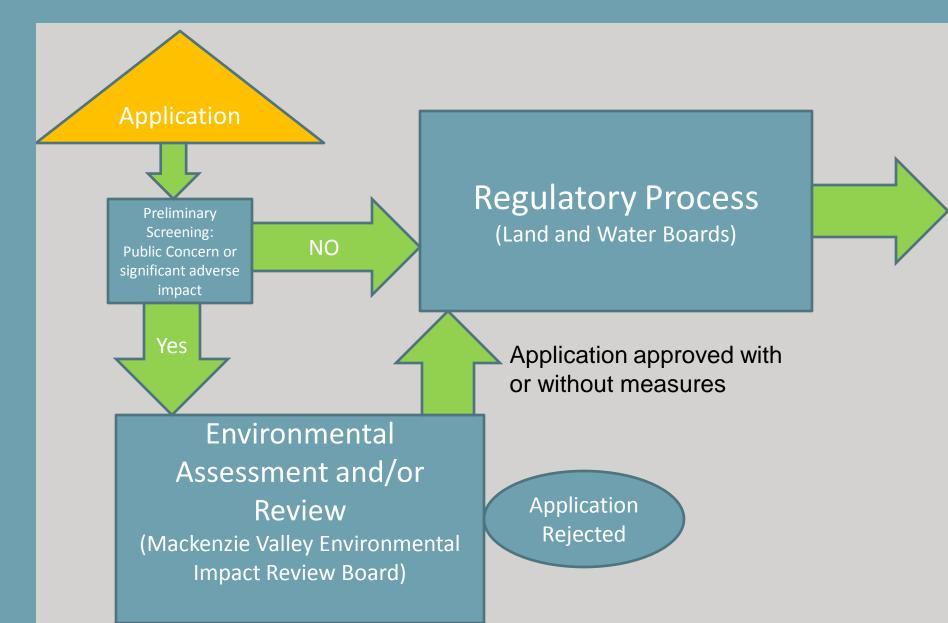
> Make a "Plan for the Land" When, where, what.



Our Northern Resources are regulated by a number of agencies



#### **Integrated System**



### Land and Water Management

#### Integrated System

"The following principles apply to this chapter: An integrated system of land and water management should apply to the Mackenzie Valley;

The regulation of land and water in the settlement area and in adjacent areas should be coordinated.

Based on principles of co-management

# Jurisdiction of the 4 Land and Water Boards of the Mackenzie Valley



# Objective

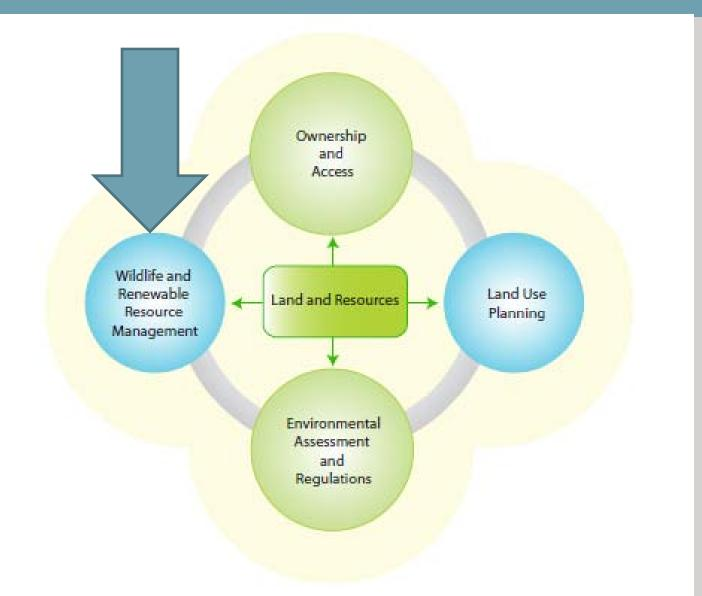
"The objectives of the Board are to provide for the conservation, development and utilization of land and water resources in a manner that will provide the optimum benefit generally for all Canadians and in particular for residents of the Mackenzie Valley."

The Boards regulate the use of land and water and deposit of waste into water. **Consider all available** scientific and traditional knowledge Land Use Water Licences Permits

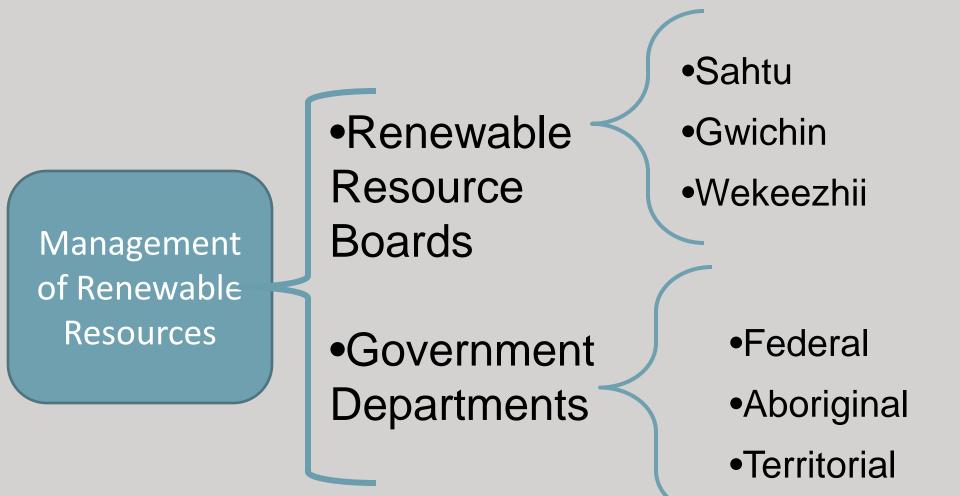
# What Tools do we use?

### Land and Water Boards

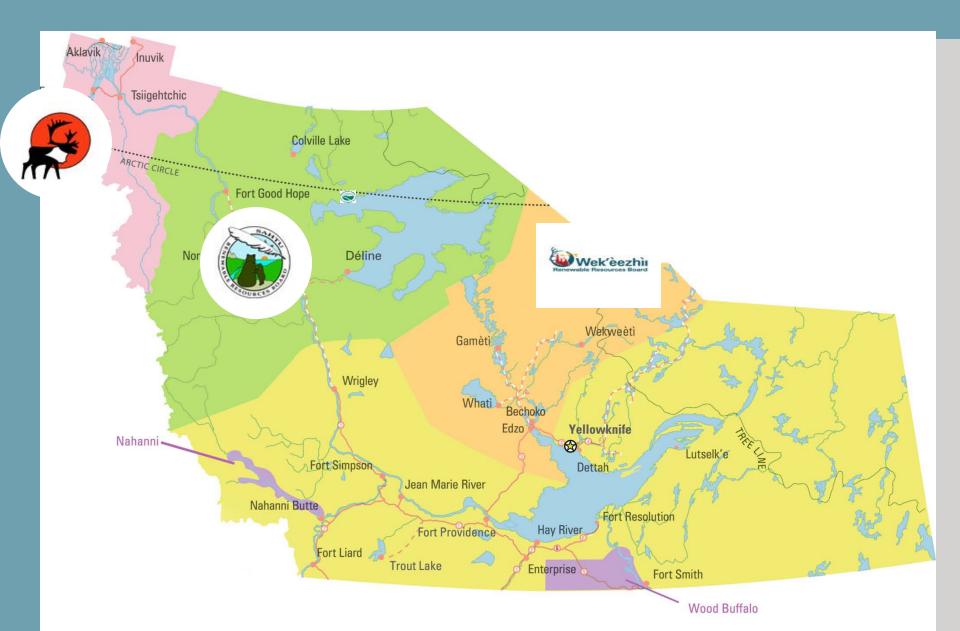
- Terms and Conditions
  - When, what, how much,
- Management Plans
  - Waste Rock, Tailings, Erosion,
- Monitoring Programs
  - Aquatic Effects, SNP, Permafrost
- Special Studies
  - Pit Lake Studies, Ammonia



Our Renewable Resources are managed by a number of agencies



#### Jurisdiction of the Renewable Resource Boards



# What Tools do we use?

Renewable Resource Boards

- -Management Plans
  - Wildlife
- -Monitoring Programs
- -Harvest Studies
- -Traditional Knowledge Programs
- Reviewing proposals for Wildlife
  Management

# What Tools do we use?

- Governments
  - -Management Plans
    - Wildlife
  - -Monitoring Programs
  - Legislation; Wildlife Act, Species at Risk
    Act, Migratory Birds Act
  - -Enforcement

